

International Journal of Environment and Geoinformatics (IJEGEO) is an international, multidisciplinary, peer reviewed, open access journal.

Development of Web-Based GIS for the Cultural Heritage of Safranbolu, Turkey

Deniz Arca, Dursun Zafer Şeker, Mehmet Alkan, Serkan Karakış, Çağlar Bayık and Hayrettin Acar

Editors

Prof. Dr. Cem Gazioğlu, Prof. Dr. Dursun Zafer Şeker, Prof. Dr. Ayşegül Tanık,

Prof. Dr. Şinasi Kaya, Assist. Prof. Dr. Volkan Demir

Scientific Committee (2018)

Assist. Prof. Dr. Abdullah Aksu, Prof. Dr. Bedri Alpar, Prof. Dr. Gülşen Altuğ, Prof. Dr. Lale Balas, Prof. Dr. Can Balas, Prof. Dr. Levent Bat, Prof. Dr. Bülent Bayram, Prof. Dr. Nuray Çağlar, Prof. Dr. Jadunandan Dash, Prof. Dr. A. Evren Erginal, Assoc. Prof. Dr. Ali Ertürk, Dr. Dieter Fritsch, Dr. Amin Gharehbaghi, Assoc. Prof. Dr. Tolga Görüm, Prof. Dr. Melike Gürel, Dr. Hakan Kaya, Prof. Dr. Fatmagül Kılıç, Assoc. Prof. Dr. Maged Marghany, Prof. Dr. Nebiye Musaoğlu, Prof. Dr. Erhan Mutlu, Prof. Dr. Masafumi Nakagawa, Prof. Dr. Haluk Özener, Prof. Dr. Erol Sarı, Prof. Dr. Elif Sertel, Prof. Dr. Nüket Sivri, Assoc. Prof. Dr. Füsun Balık Şanlı, Prof. Dr. Uğur Şanlı, Assoc. Prof. Dr. Hasan Özdemir, Prof. Dr. Taşkın Kavzoğlu Assoc. Prof. Dr. Oral Yağcı, Prof. Dr. Seyfettin Taş, Assoc. Prof. Dr. Baki Yokeş, Assit. Prof. Dr. Sibel Zeki

Abstracting and Indexing: DOAJ, Index Copernicus, OAJI, Scientific Indexing Services, JF, Google Scholar

RESEARCH ARTICLE

Development of Web-Based GIS for the Cultural Heritage of Safranbolu, Turkey

Deniz Arca¹, Dursun Zafer Şeker^{2,*}, Mehmet Alkan³, Serkan Karakış⁴, Çağlar Bayık⁴, Hayrettin Acar⁵

¹ Dokuz Eylül University, Department of Izmir Vocational School, 35000, Izmir, TR

² Istanbul Technical University, Civil Engineering Faculty, Department of Geomatics Engineering, 34469, Maslak, Istanbul, TR

³ Yıldız Technical University, Department of Geomatics Engineering, Davutpasa Campus, 34220, Esenler, Istanbul, TR

⁴ Bulent Ecevit University, Department of Geomatics Engineering, 67100, Zonguldak, TR

⁵Karadeniz Technical University, Department of Geomatics Engineering, 61100, Trabzon, TR

	Received XX, YYY 2018
E-mail: seker@itu.edu.tr	Accepted XX, YYY 2018

Abstract

Heritage and culture are two important components for the historical sites all over the world. Furthermore, cultural heritage is an important term regarding the question of how such historical sites may be valued. Cultural heritage areas of countries have great significance in terms of history, tourism, recognition of the country and economy. Not only having historical heritage is important, but also it is very important to protect and revitalize these sites. For this purpose, UNESCO lists the heritage sites with the aim of helping the countries. In this regard, Turkey has nine historical premises under protection by UNESCO, and one of them is the Safranbolu historical city. The main goal of this study is the 3D modelling of all historical constructions as similar to real status in Safranbolu historical city and the creation of an information system. Firstly, a GIS-based management system has been developed through cultural heritage documentation for this historical city. All registered historical buildings and 3D models of selected buildings that are produced using close range photogrammetric technique are assigned within the database. Data coming from different sources related to these registered buildings were published and distributed via internet by a web-based information system designed specifically for this study.

Keywords: Cultural Heritage, 3D Model, Photogrammetry, Web-based GIS, Safranbolu.

Introduction

Turkey is a land that has been host to a multitude of different civilizations throughout history, with its culture-related qualities for reasons such as its location on migration and trade routes, the linking of Asia and Europe, the fertility of its land and its climate for people's survival. Cultural heritage is jeopardized by time-dependent natural processes and humaninduced threats, with prevention actions sometimes being the only remedy (Jones, 1986, Stovel, 1998, Jokilehto, 2000, Kaya, et al., 2008; Wang, 2015, Rainieri et al., 2013, Drdácký, 2007; Agapiou, et al., 2015; Kıvılcım 2016; Büyüksalih, 2016). & Duran, Anthropogenic influences, such as surface recession from human contact, are now being

assessed, measured, mapped, and linked within GIS (Paradise, et al., 2012; Ovalı & Şeker, 2017). Documentation and preservation of cultural heritage that co harbour extensive knowledge dating back to centuries ago that needs to be passed down to future generations are indispensable elements (Öniz, et al., 2015; Uslu et al. 2016).

Cultural heritage; is the combination of intangible and tangible products originated from society's knowledge and experiences which are adapted to next generations in various ways of preservation (Öztemiz 2016). Cultural Heritage is known as an invaluable asset of human being, which portrays his achievements over centuries (Hassani 2015). In other words Cultural heritage sites are

How to cite this paper:

Arca, D., Şeker, DZ., Alkan, M., Serkan, K., Bayık, Ç. & Acar, H. (2018). Development of Web-Based GIS for the Cultural Heritage of Safranbolu, Turkey. *International Journal of Environment* and Geoinformatics (IJEGEO). 5(3), 368-377. DOI: 10.30897/ijegeo.457184

incontestable documents of cultural history of the world. Their thorough study is an obligation of this era to mankind's past and future (Baez and Herrero 2012; Del Saz Salazar and Montagud Marques 2005; Georgopoulos and Ioannidis 2004; Meyer et al. 2007; Vecco 2010; Yılmaz et al. 2007). Substantial historical monuments and monumental groups were covered by UNESCO (Arizpe et al. 2000; Klamer 1999).

Cultural heritages are further subdivided into monuments, groups of buildings, and sites. The cultural heritage is the most important evidence of the past. Unfortunately, Historical artifacts, surviving from the past until today, expose a great deal of destruction, both natural and unnatural (Maras et al. 2016; Erginal, 2017) Thus, it should be taken some protections to control these historical features to the reasons of potential deterioration human reactions et al. 2002) Protecting (Güney., and maintaining historical heritage is an important element in terms of culture and tourism. With the help of the obtained documents, it will be possible to reach to all kinds of information for any work to be done on historical artifacts or areas. An information system created with the use of digital close range photogrammetry and Geographical Information Systems (GIS) will provide an environment that is accessible by researchers or administrators working on and interested in protection of historical artifacts or areas (Georgopoulos and Ioannidis 2004; Bedate et al. 2004). In the recent years, the usage of GIS has been rapidly increasing and it became the main tool for analyzing spatial data in unprecedented number of fields of activities (Droj, 2010). More and more central and local authorities responsible for cultural heritage embarked on creating complex and integrated information systems, having GIS as one of the main infrastructure component (Petrescu, 2012). Traditional geodetic surveying and conventional architectural representation are typically 2D visualizations of an object that consist of plans, sections, profiles, and rectified images (Yakar & Doğan, 2018). 3D modeling and visualization of historical and cultural heritages is a multi-faceted and complex process. Digital terrestrial photogrammetry is an effective and useful method for documentation of the heritages (Meyer et al. 2007; Bedate et al. 2004; Kulur and Yılmazturk 2005; Sienz et al. 2000), where GIS is widely used (Perez 1999). Cultural heritage digitization and 3D modelling processes are mainly based on laser scanning and digital photogrammetry techniques to produce complete, detailed and photorealistic three-dimensional surveys (Tucci, et al., 2017). Nowadays, web-based GIS applications are the most effective means of communication that add a new dimension to the way of using spatial data on applications and mapping activities (Longley et al. 2001). Turkey is one of the countries that owns many historical artifacts extending from past to present. In Turkey, one of these historical areas under protection of UNESCO is Safranbolu City bearing many historical places as a part of the cultural heritage. UNESCO selected historical Safranbolu settlement to the world heritage list in 1994, and its natural entity has been well conserved since then (Duran 2003; URL-1; Seker et al. 2010).



Fig. 1. Location and different cultural examples of the study area

The purpose of this study is established an internet based information system and the 3D modelling of all historical constructions as similar to real status in Safranbolu historical city. As a result of achieving the objectives of

the study each user will be provided to reach the data spatial (building location and 3D images) and non-spatial (All verbal information of historical buildings) about the historic town of Safranbolu. Thanks to the project, all the constructions in Safranbolu were reported enduringly, and similar to architectural features were integrated to this information system. Eventually both Safranbolu and our country will benefit from this study.

The Study Area

In this study, Safranbolu historical city has been selected as the study area. It is located in the inner part of the Western Black Sea Region (Fig. 1). Safranbolu has a wide range of cultural monuments 1300 of which are registered by the officially and under protection. The city of Safranbolu is known as one of the bestpreserved city. At this success of the city has brought the title of "Capital protection" to itself. The region was called Paplogonya in the Iliad written by Homer in ancient times. Hittites, Phrygians, Lydians, Persians, the Hellenistic Kingdoms, Romans, The Seljuks, Cobanoğulları, Candaroğulları and the Ottomans established dominance in the region respectively (URL-2; Aksoy and Kus (2001).

3D Modeling of Historical Monuments

As a part of Cultural Heritage enhancement process, the 3D digital modelling of historical

structures play a more and more crucial role for the monitoring of the documentation and restoration phase, mainly looking forward a continuous control in spatial-temporal dimension (Barazzetti et al. 2015; Dore et al. 2015; Oreni et al. 2014; Ludwig et al. 2013).

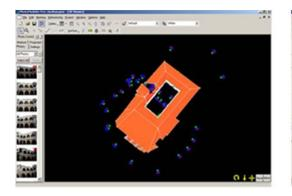
According to (Scherer 2002), Traditional manual methods, topography, photogrammetry, and scanning can be thought as the four principal methods that are anaylzed to compose metric documentation. The preferred method or another one is to rely on some reasons: end use, accuracy required, budget available, and the features of the structure which is reported.

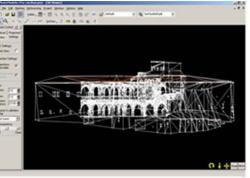
This study involves the stages of 3D modeling of the historical buildings in Safranbolu with appropriate scientific techniques, removes all cadastral and the building data of Safranbolu, designing the GIS within the historical context for the organization of details and presenting the historical application on web-based GIS. For this reason digital photogrammetry method is selected to produce required 3D model of some selected buildings.



Fig. 2. Buildings which produced 3D model

Essential preparations for the photogrammetric evaluation was made after surveying in order to making the three-dimensional models. Photogrammetric assessment has been completed and 3D structures were modeled for the monuments; Cinci Caravanserai, Kazdağlıoğlu Mosque, the Old Government Building, Kuleli Residence, Paçacıoğlu Residence, Clock Tower and Karaali Street (Fig. 2). These historical buildings named "Cinci Caravanserai" and "Kazdağlıoğlu Mosque" has been selected to evaluate photogrammetric procedures in this study in details. Produced results for the other monuments are related and presented in the system. The documentation of cultural heritage by photogrammetric method is carried out in two stages, namely land and office works. In the field studies, the objenin coordinate system is defined, the control points marked on the ancient artifacts are measured and photographs of the antique artifacts are taken. In office work, camera calibration is done, pictures are transferred to computer and evaluation is done with photogrammetric software (Uslu 2016).







С

Fig. 3. (a) Photo taking position of the Cinci Caravanserai (b) Drawing of the buildings line (c) The 3D model covered with the photographs of the Cinci Caravanserai.


In studies primarily building which photogrammetric evaluation and followed by the three-dimensional model to be built pictures being taken in accordance with the principles photogrammetric and it is produced in the form of a data point line or area related to the structure with the help of pictures taken, in the later stages of modeling obtained surface may be coated by different surface or with image textures for objects. Photographs were taken from different views.

After the image taking process is completed, the evaluation process and the creation of the threedimensional model are starting. Data are texted on the Photomodeler 6.0 version and adjustments were made on the photos. Three– dimensional forms of the building were obtained using the photos from different angles. The application of Cinci Caravanserai and Kazdağlıoğlu Mosque were completed by covering photos over the obtained product (Fig. 3 and Fig.4.).

Web Based GIS for the Safranbolu Historical City

Advancement of Web-GIS are based on related information which have realms of the example

GIS systems and GIS science, using supports from a larger part of including geography, cartography, modeling, geo-visualization, computer science, and spatial decision-making. Web-based GIS favors the possible for progress in other areas such as spatial analysis and modeling, mobile services, 3D data access and questioning forecasted to examine highly project to the point in the future times.






Fig. 4. (a) Drawing of the buildings line (b) The 3D model covered with the photographs (c) view of 3D solid model of Kazdağlıoğlu Mosque

In this study web-based GIS has been design and develop for the Safranbolu cultural heritage. In the Web-Based GIS of Safranbolu, spatial objects are formed with parcels and

372

buildings constructed within parcels. These spatial objects are represented with the "polygon" data type in the database. Besides, road is also spatial object are represented with the "line" data type in the database. Other data information is attribute data that is parcels, owner's information, buildings, roads, address information etc. 1/1000 scale digital cadastral maps of the Safranbolu obtained from the city municipality in CAD format is used as the main geographic data. The first procedure is transferring from CAD to ArcGIS as the first process. And then, data were evaluated in GIS by creating topological infrastructure.

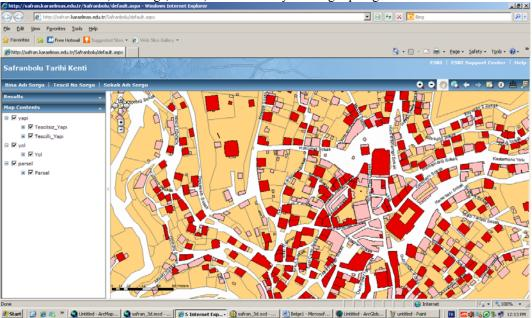


Fig. 5. The view of registered and non-registered buildings in the center of old Safranbolu area.



Fig. 6. Views from designed Web based GIS (a) Cinci Caravanserai. (b) The Old Government

The vector map of the old city center part of the Safranbolu city is given in Fig. 5. In this figure, registered and unregistered buildings are shown. Web-based GIS system whose components, development process, working principle and advantages are discussed with emphasis on the contribution of professional discipline. To use with Web technology (Sebillo et al. 2003) this step can imply to the whole software outputs and services which gives geographic knowledge in various sides to approach. The given presentation which Web GIS attempts with included profit in the shape of supporting the end user with complete and synthetic, both structural and temporal, that has a environment effect of information within a casual customizable user-friendly graphical combine (Kulawiak et al. 2010). In this study, ArcGIS server is used for Web-GIS applications. ArcGIS Server interfaces using for design and develops of Web-server portal. Information system which provides approach through the Internet which gives reservation in various ways. It can be thought as the list objection and the analyzing objection. The consequence, analysis the consequence of the objection that is counted as the "Results" part. The file of in this part, which works with choosing the building, the order of representation to the confluence or related to the knowledge that can be used (Fig. 6).

Conclusions

Cultural heritage protection and restoration is important topic for the historical monuments. The protection of cultural heritage is a major issue for modern societies, both from economic and cultural viewpoints. Due to Turkey has a lot of registered and unregistered historical sites and monuments which under different threats and they should be documented as soon as possible. Thus, there is an increase demand for the documentation studies using modern tools such as GIS and photogrammetry for these sites.

In this study has been given some outcomes of a case study for GIS, Web-GIS, digital recording and 3D modeling. In this study, first step is design and develop GIS infrastructure. Also, the 3D models of the structures can be come up within highly significance not only gathering acceptable knowledge of the buildings and better observation of their visual. With the characterization, exclusively, it can useful with the factual model to analyze the features better for the users. In the next step of project, all data (photos, the videos, architectural drawings etc.) and models (3D and VRLM) related to selected historical building will be presented on the internet. In our country, such a study has not been carried out before. With this study was presented in the

historic town of Safranbolu and digital cultural archive was created. As a result, tourism, public and municipalities have contributed. By this way many visitors will have a chance all over the world to visit one of the cultural heritages of Turkey and they will also have the opportunity to make different queries about the Safranbolu.

With applications created for this study historical places, which spread to a large part of our country, to protect, to be recorded and transferred to future generations in a sustainable manner is thought to create a window

References

- Agapiou, A. Lysandrou, V., Alexakis, DD., Themistocleous, K., Cuca, B., Argyriou, A., Sarris, A. & Hadjimitsis, DG. (2015).
 Cultural heritage management and monitoring using remote sensing data and GIS: The case study of Paphos area, Cyprus, *Computers, Environment and Urban Systems*, Vol 54: 230-239
- Aksoy M & Kuş A (2001) Museum Kent Safranbolu, Safranbolu Service Association Culture Publication, No:1, *Bursa Research Publishing, Izmir* (in Turkish).
- Alauddin, M. (2014). Optimization of Water-Allocation Networks with Multiple Contaminants using Genetic Algorithm. *Internationa journal of Biologica and Chemical Science*, 1(1).
- Arizpe L, Preis A. & Taurus M (2000) World culture report: 2000: cultural diversity, conflict and pluralism, UNESCO.
- Arzu, F.E. & Fatma, G. (2013). DRASTICbased methodology for assessing ground water vulnerability in the Gümüshaciköy and Merzifon basin (Amasya, Turkey). *Earth Sciences Research Journal*, 17(1): 33-40.
- Báez A. & Herrero LC (2012) Using contingent valuation and cost-benefit analysis to design a policy for restoring cultural heritage. *Journal of Cultural Heritage*, Vol. 13:235-245.
- Barazzetti L, Banfi F, Brumana R, Gusmeroli G, Oreni D, Previtali M, Roncoroni F. & Schiantarelli G (2015) BIM from laser clouds and finite element analysis: combining structural analysis and geometric

complexity. In: The International Archives of the Photogrammetry, *Remote Sensing and Spatial Information Sciences.*, XL-5/W4, 345–350.

- Bedate A, Herrero LC. & Sanz JA (2004) Economic valuation of the cultural heritage: application to four case studies in Spain. *Journal of cultural heritage*, Vol. (5): 101-111.
- Büyüksalih, İ. (2016). Building Zone Regulation Compliance Using LIDAR Data: Real-Life Tests in İstanbul, International Journal of Environment and Geoinformatics (IJEGEO), 3 (1), 48-55.
- Del Saz Salazar S. & Montagud Marques J (2005) Valuing cultural heritage: the social benefits of restoring and old Arab tower. *Journal of Cultural Heritage*, Vol. (6):69-77.
- Dore C, Murphy M, McCarthy S, Brechin F, Casidy C. & Dirix E (2015). Structural Simulations and Conservation Analysis-Historic Building Information Model (HBIM), The International Archives of the Photogrammetry, Remote Sensing and Spatial Information Sciences. 3D Virtual Reconstruction and Visualization of Complex Architectures, 25-27 February, Avila, Spain, 351-357.
- Droj, G. (2010). Cultural Heritage Conservation by GIS. GISopen konferencia
- Duran Z. (2003). Documentation and analysis of cultural heritage by photogrammetric methods and GIS (in Turkish). Ph.D. thesis, ITU Graduate School of Science Engineering and Technology, Istanbul.
- Erginal, G. (2017). Impact of geographical factors on coastal tourism between İğneada and Kastro Bay, Thracian Black Sea coast, Turkey, International Journal of Environment and Geoinformatics (IJEGEO), 4(3): 214-226.
- Georgopoulos A. & Ioannidis G (2004) Photogrammetric and surveying methods for the geometric recording of archaeological monuments, archaeological surveys. *The Olympic Spirit in Surveying, FIG working week.*
- Güney C, Özsavasci A., Özoner B, Thys-Senocak L. & Çelik RN (2002). Virtual 3D GIS Application at the Ottoman Fortresses on the Dardanelles, in: *The International Conference On Heritage Management*

Mapping–GIS and Multimedia, UNESCO World Heritage in the Digital Age, Citeseer: 21-23.

- Hassani F (2015) Documentation of cultural heritage techniques, potentials and constraints. The International Archives of the Photogrammetry, Remote Sensing and Spatial Information Sciences, Volume XL-5/W7, 2015 25th International CIPA Symposium, 31 August – 04 September, Taipei, Taiwan
- Jokilehto J (2000), ICCROM's involvement in risk preparedness, *Journal of the American Institute for Conservation*, Vol. 39(1).
- Jones, BG. (1986). Protecting historic architecture and museum collections from natural disasters, *Butterwarths*.
- Kaya, H., Orakçı, V. Yücel, ZY. & Gazioğlu, C. (2008). Yerel Yönetimlerde Afet Risk Yönetimi, Ulusal Jeomorfoloji Sempozyumu, 294-301 (In Turkish).
- Kıvılcım, CO. & Duran, Z. (2016). A Semi-Automated Point Cloud Processing Methodology for 3d Cultural Heritage Documentation. XXIII ISPRS Congress, Commission V, 41(B5), 293-296.
- Klamer A (1999). The Values of Cultural Heritage: Merging Economic and Cultural Appraisals. In R. Mason (Ed.), *Economics* and Heritage Conservation: A Meeting Organized by the Getty Conservation Institute, December, 23-61. The Getty Institute, Los Angeles.
- Kulawiak M, Prospathopoulos A, Perivoliotis L, Kioroglou S. & Stepnowski A (2010) Interactive visualization of marine pollution monitoring and forecasting data via a Webbased GIS, *Computers & Geosciences*, (36):1069-1080.
- Külür S & Yılmaztürk F (2005) 3Dreconstruction of small historical objects to exhibit in virtual museum by means of digital photogrammetry, *CIPA 2005 XX, in: International Symposium, International Cooperation to Save the Worlds Cultural Hertitage.*
- Longley PA, Goodchild MF, Maguire DJ, Rhind DW (2001) *Geographic information system and Science*, England: John Wiley & Sons, Ltd.
- Ludwig M, Herbst G, Rieke-Zapp D, Rosenbauer R, Rutishauser S, Zellweger A (2013) The advantages of parametric

modeling for the reconstruction of historic buildings. The example of the in war destroyed church St. Catherine of (Katharinenkirche) in Nuremberg, The International Archives of the Photogrammetry, Remote Sensing and Spatial Information Sciences, Volume XL-5/W1, 3D-ARCH 2013-3D Virtual Reconstruction and Visualization of Complex Architectures, 25-26 February, Trento Italy, 161-165.

- Maras EE, Haciefendioglu K, Birinci F, Uslu G (2016) Composing 3D models with digital photogrammetry for documentation of historical bridges and making dynamic analyzes (Example of Historical Kurt Bridge). *Journal of Map*, (1).
- Meyer E, Grussenmeyer P, Perrin JP, Durand A, Drap P (2007) A web information system for the management and the dissemination of Cultural Heritage data. *Journal of Cultural Heritage*, (8): 396-411.
- Oreni D, Brumana R, Della Torre S, Banfi F, Barazzetti L, Prevital M (2014) Survey turned into HBIM: the restoration and the work involved concerning the Basilica di Collemaggio after the earthquake (L'Aquila), *The International Archives of the Photogrammetry, Remote Sensing and Spatial Information Sciences, Volume II-5, ISPRS Technical Commission V Symposium,* 23 – 25 June, Riva del Garda, Italy, 267-273.
- Ovalı, U. & Şeker, DZ. (2017). 3D Documentation of Archaeological Excavations Using Image-Based Point Cloud, International Journal of Environment and Geoinformatics (IJEGEO), 4(1), 8-16.
- Öniz, H., Kaya, H. & Gazioğlu, C. (2015). Akdeniz Kıyılarında Jeoarkeolojik Araştırmalar, *II. Kıyı ve Deniz Jeolojisi Sempozyumu*, 133s (In Turkish).
- Öztemiz S (2016) Open access to digitized cultural heritage products in turkey: a model offer. *Hacettepe University, Institute of social sciences, Depeartment of Information and Document Management, Phd Thesis,* Ankara.
- Paradise, TR. (2012). Cultural Heritage Management and GIS in Petra, Jordan, *ArcNews*-Summer 2012.

- Perez A, Diego T. & Carreras M (1999) Digital photogrammetry integration possibilities to heritage record by an architectural information system, in: *XVII CIPA International Symposium*, 3-6.
- Petrescu, Florian. (2012). The use of GIS technology in cultural heritage. XXI *International CIPA Symposium*, 01-06 October 2007, Athens, Greece
- Rainieri, C., Fabbrocino, G., Verderame, GM: (2013). Non-destructive characterization and dynamic identification of a modern heritage building for serviceability seismic analyses,60, NDT & E International: 17-31
- Scherer M (2002) About the synthesis of different methods in surveying, International Archives of *Photogrammetry Remote Sensing and Spatial Information Sciences*, (34): 423-429.
- Sebillo TG, Tucci M, & Vitiello G (2003). A Web GIS For Promoting Archaeological Assets, *International Cultural Heritage Informatics Meeting - ICHIM*, Dipartimento di Matematica Informatica University of Salerno, Italy.
- Şeker DZ, Alkan M, Kutoğlu H, Akcin H, Kahy Y (2010) Development of a GIS Based Information and Management System for Cultural Heritage Site; Case Study of Safranbolu. in: *FIG Congress (CD)*, Sydney, April 10-16.
- Sienz J, Szarvasy I, Hinton E, Andrade M (2000) Computational modelling of 3D objects by using fitting techniques and subsequent mesh generation, *Computers & Structures*, (78): 397-413.
- Stovel, H. (1998). Risk preparedness: A management manual for World Cultural Heritage, *ICCROM 98*.
- Tucci, G., Bonora, V., Conti, A. & Fiorini, L. (2017). High-Quality 3d Models And Their Use In A Cultural Heritage Conservation Project, *The International Archives of the Photogrammetry, Remote Sensing and Spatial Information Sciences, Volume XLII-*2/W5, 2017 26th International CIPA Symposium 2017, 28 August–01 September 2017, Ottawa, Canada: 687-693.
- URL-1, (2010). City of Safranbolu, UNESCO World Heritage Centre, http://whc.unesco.org/archive/advisory_bod y_evaluation/614.pdf.

376

- URL-2, (2007) City of Safranbolu, UNESCO World Heritage Centre, http://whc.unesco.org/archive/advisory_bod y_ evaluation/614.pdf
- Uslu A (2016) 3 dimensional modelling of cultural heritages and presenting on the web, Afyon Kocatepe University, Graduate School of Natural and Applied Sciences Depeartment of Geomatic Engineering, M.Sc. Thesis.
- Uslu A, Polat N, Toprak AS, Uysal M (2016) Sampling of 3d modelling of cultural heritage using photogrammetric method. *Electronic Journal of Map Technologies*, (8): 165-176.
- Vecco M (2010) A definition of cultural heritage: From the tangible to the intangible, *Journal of Cultural Heritage*, (11) 321-324.
- Wang, JJ. (2015) Flood risk maps to cultural heritage: Measures and process, *Journal of Cultural Heritage*, 16(2): 210-220
- Yakar, M. & Doğan, Y. (2018). GIS and threedimensional Modeling for Cultural Heritages, *International Journal of Engineering and Geosciences (IJEG)*, Vol; 3(2): 50-55.
- Yılmaz HM, Yakar M, Gulec SA & Dülgerler, ON (2007) Importance of digital close-range photogrammetry in documentation of cultural heritage. *Journal of Cultural Heritage*, (8): 428-433.