

www.sciencevision.org

Research Note

Sci Vis Vol 14 Issue No 1 January-March 2014 ISSN (print) 0975-6175 ISSN (online) 2229-6026

# Preliminary assessment on water quality and biodiversity in and around Palak Dil in southern Mizoram, India

Lalmuansangi and H. Lalramnghinglova<sup>\*</sup>

Department of Environmental Science, Mizoram University, Aizawl 796004, India

Received 12 January 2014 | Revised 13 March 2014 | Accepted 17 March 2014

## ABSTRACT

The present study was conducted during March to September 2013 at Palak Dil, the largest lake in Mizoram, which is located between 92°52′-92°55′E longitude and 22°10′-22°13′N latitude in the remote part of Mara Autonomous District Council in the southern part of Mizoram near the border of Indo-Burma hotspots region. The Palak Dil is a nationally recognized natural lake and the catchment area is approximately 18.5 sq km and the total water body is around 1.5 sq km only. The water quality, *viz.* temperature, pH, total dissolved solids, electrical conductivity, acidity, alkalinity, dissolved oxygen, biological oxygen demand, carbon dioxide, total hardness, chloride, nitrate, phosphate and iron were analyzed and found that all the parameters are within the standard limits given by various scientific agencies, but the water is not pure as expected. This can be accrued to the developmental works that were undergoing around the lake. Study on biodiversity was carried out by field enumeration, collection and identification of the flora and fauna. It was observed that the ecosystem in which birds and animals living there is gradually degrading due to anthropogenic activity and developmental works.

Key words: Assessment; water quality; biodiversity; Palak Dil; Mizoram.

## INTRODUCTION

Lakes are one of the important natural wetlands. Wetlands are the transitional zones that occupy the intermediate position between dry land and open water. They encompass diverse and heterogeneous habitat ranging from rivers flood plains and rain fed lakes to swamp, estuaries, and salt marshes.<sup>1</sup>Generally, wetlands communities are highly dynamic as they are located at the interface of terrestrial and aquatic ecosystem. The species richness and the biodiversity in such area are quite high, as they offer special habitat for many macrophytes, planktons, invertebrates, and vertebrates. The richness is mainly attributed to the spatial heterogeneity, that is, the greater the number of niches the greater is the opportunity for successful invasion by species. Due to developmental activities and needs for human consumption, the ecology of wetlands is depleting in different ways. Mizoram is

Corresponding author: Lalramnghinglova Phone: +91-9436144392 E-mail: <u>environscience.mzu@gmail.com</u>

#### Lalmuansangi and Lalramnghinglova

one of the north-eastern States of India having a total geographical area of 21,081 sq km with a small population of 1,091,014, the density being 52 per sq km.<sup>2</sup> Developmental works that were going-on can severely affect the ecological aspects of the wetland. Palak Dil is a small but a recognized national wetland in Mizoram. Lakes are locally called "Dil". There are just a few such 'Dil' which scattered here and there, but they are tiny pools or marshy depressions, such as, Rengdil (0.6 sq km radius), Rungdil (0.75 sq km radius), Diltlang (0.5 sq km radius), Hmawngbu (0.7 sq km radius) and Tamdil (0.8 sq km radius).<sup>3</sup>

# **MATERIALS AND METHODS**

#### Study site

Palak Dil is located between 92°52'- 92°55'E longitude and 22°10'-22°13'N latitude. The lake

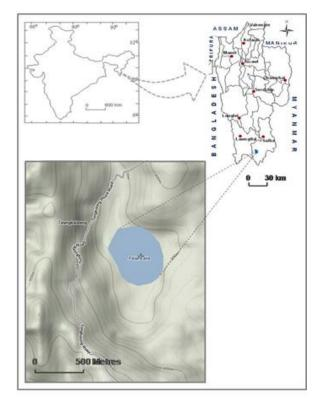


Figure 1. Location map of Palak Dil.

is unique and pristine in nature and situated in a remote part of the Mara Autonomous District Council in Saiha District in the international border of Indo-Burma hotspots region and falls under the Palak Wildlife Sanctuary of Mizoram (Fig. 1). The distance from Aizawl is 390 km to the south and 97 km from Saiha, the district headquarters. The catchment area is approximately 18.5 sq km and the total water body is around 1.5 sq km. The Mara community called the lake as "Pala Tipo". Pala Tipo is the only natural lake in Mizoram and is fairly rich in flora and fauna. The lake lies in between Phura and Tokalo villages; and the Tokalo Village Council (the grass root governance institution) is responsible for regulating the use of the lake as well as the land and forests surrounding it. Beyond the lake and towards Myanmar lie large swathes of forests that are exposed to very limited and low intensity local use.

#### Water quality

The water samples were taken from five sampling sites, *viz.*, Site-1 (East), Site-2 (North), Site-



Figure 2. Photograph of Palak Dil.

Science Vision © 2014 MAS. All rights reserved

3 (West), Site-4 (South) and Site-5 at the centre of the lake every two months from March- September 2013. The American Public Health Agency (APHA) 1998 was employed for analyzing the water quality.<sup>4</sup> All the water samples were tested in the field by Hanna Soil & Water Analysis Kit, except iron and biological oxygen demand which were tested in the laboratory of PHE Department, Saiha.

#### **Biodiversity**

Biodiversity was studied by field investigation, collection and identification of the flora and fauna during the study period. Plant collection and processing was done using standard methods given by Bridson and Forman,<sup>5</sup> Jain and Rao<sup>6</sup> and Womersly<sup>7</sup>. Zoological specimens were identified with the help from Department of Zoology, Mizoram University, Aizawl, and Zoological Survey of India, Kolkata.

## **RESULTS AND DISCUSSION**

## Water quality

The water sample collected from five different sampling sites were analyzed by using portable Hanna Water Testing Kit for the physicochemical properties of water, viz. temperature, pH, electrical conductivity (EC). Total dissolved solids (TDS), acidity, alkalinity, carbon dioxide,  $(CO_2)$  dissolved oxygen (DO), biological oxygen demand (BOD), total hardness, nitrate, phosphate, chloride and iron. All the water samples were tested at the field itself except iron biological oxygen demand for want of appropriate equipments but were tested in the laboratory. The average reading taken from all the sites during March-September 2013 is presented in Table 1, and histograms showing the physical and chemical parameters in Fig. 3 and 4.

Temperature decreases from April due to change in season and decrease in surface temperature. There was a slight decrease in pH and alkalinity possibly due to increase in water volume which was raised by construction of 1m high retention wall above the natural water volume during rainy season which decreases the ion concentration in the water. The same reason was found with the results of TDS which decreases from March to September. Acidity was found to be lowest in May-June. Dissolved oxygen was almost same during the sampling period, but the reading was low rather than expected. However, all the parameters were found within the standard limits given by World Health Organization.

## **Biodiversity**

Biodiversity was studied by field investigation, collection and identification of the flora and fauna during the study period.

#### Flora

The lake is bounded by tropical evergreen mixed with moist deciduous forests. The flora in and around the Palak Dil was reported by Lalramnghinglova *et al.*<sup>8</sup> The dominant and emergent species is *Dipterocarpus retusus*. The highly valued timber yielding species include *Dipterocarpus turbinatus, Terminalia myriocarpus, Gmelina orborea;* ethno-medicinal plants include *Bombax insigne, Carralia brachiata, Dendroxnide sinuata, Anacolosa cresipes, Bacauria sapida, Psychotria calocarpa* and *Buettneria aspera, Pasderia foetida, Mikania micrantha* among climbers; and, *Trapa natans* var. *bisinosa, Hydrilla* and tall reeds among macrophytes. The common plant species are presented in Table 2-5.

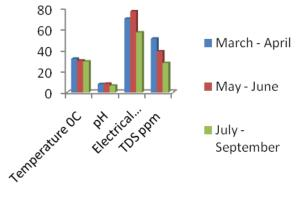
#### Fauna

Robertson,<sup>9</sup> a Scottist naturalist reported the avifauna of Palak Dil in 2006. The list of birds include Buceros bicornis, Anthracoceros albirostis, A.malabaricus, Garullex leucoluphus, Polyplectron bicalcaratum, Trachybaptus ruficollis, Gallus gallus, Ardeo grayii, Porphrycio porphyrio, and Upupa epops. Migratory birds used to visit this place;

## Lalmuansangi and Lalramnghinglova

Table 1. Water quality of Palak Dil (April- September
2013). n=5.

	Months		
Parameters	March– April	May– June	July– Sep
Temperature °C	32	30.2	29.4
рН	8.0	8.3	6.5
Electrical Conductivity	70	77	57
TDS ppm	51.03	39	28
Acidity mg/l	2	1	2
Alkalinity mg/l	8	6	4
Carbon dioxide	2	4	4
Dissolved oxygen	5.8	5.2	5.6
Biological oxygen demand	3.4	3	3
Total hardness	6	8	8
Nitrate mg/l	>47	>47	>47
Iron mg/l	1	1	1
Chloride	8	10	10
Phosphate	0.42	0.46	0.44





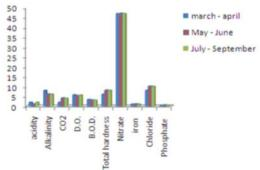


Figure 4. Graph representing chemical parameters.

Scientific name	Family	Local name
Albizzia procera Roxburgh	Mimosaceae	Kangtek
Artocarpus chaplasha Roxburgh	Moraceae	Tatkawng
Artocarpus lakoocha Roxburgh	Moraceae	Theitat
Chukrasia tabularis Anthony Juss	Melaiceae	Zawng-tei
Dipterocarpus retusus Blume	Dipterocarpaceae	Thingsen
Dipterocarpus turbinatus Gaertn C.F	Dipterocarpaceae	Lawngthing
Dendrocnide sinuate Blume	Urtacaceae	Thakpui
Duabanga grandiflora (DC.) Walpers	Sonneratiaceae	Zuang
Ficus sp.	Moraceae	Hmawng
Gmelina arborea Roxburgh	Verbenaceae	Thlanvawng
Haematocarpus validus Miers	Menispermaceae	Theichhungsen
Lagerstromia speciousus Persoon	Lythraceae	Thlado
<i>Mesua ferrae</i> Linneus	Clusiaceae	Herhse
Michelia champaca Linneus	Magnoliaceae	Ngiau
Schima wallichii Choisy, J.D	Theaceae	Khiang
Terminalia myriocarpa Van Heurck & Mueller Argoviencis	Combrateceae	Char
Tetrameles nudiflora R. Br.	Datiscaceae	Thingdawl
<i>Toona ciliate</i> Roemer, M.J	Meliaceae	Teipui
<i>Willughbeia edulis</i> Roxburgh	Apocyanaceae	Vuakdup

Table 2. Common tree species in and around Palak Dil.

Science Vision © 2014 MAS. All rights reserved

## Preliminary assessment on water quality and biodiversity in and around Palak Dil

Table 3. Climbers and herbs.

Scientific name	Family	Local name
Bacaura ramniflora Loureiro	Euphorbiaceae	Pangkai
Clerodendrum infortunatum Linnaeus	Verbanaceae	Phuihnamchhia
Cheilocostus speciousus C.Specht	Costaceae	Sumbul
Homalomena aromatic Schott	Araceae	Anchiri
<i>Mikania micrantha</i> Kunth	Compositae	Japanhlo
Pandanus pseudofoetidus Martelli	Pandanaceae	Ramlakhuihthei
Phrygnium placentarium Blume	Marantaceae	Hnahthial

## Table 4. Cane species.

Scientific name	Family	Local name
Arenga pinnata Merrill	Arecaceae	Thangtung
<i>Bambusa tulda</i> Roxburgh	Poaceae	Rawthing
Borassus flabellifer Linnaeus	Arecaceae	Siallu
Calamus erectus Roxburgh	Arecaceae	Thilthek
Calamus flagellum Griffith,W.	Palmae	Hruipui
Calamus tenuis Roxburgh	Arecaceae	Thilte
Caryota mitis Loureiro	Arecaceae	Meihle
Caryota urens Loureiro	Arecaceae	Tum
Daemonorops jenkinsiana Griffith,W.	Arecaceae	Raichhawk
Dendrocalamus longispathus Kurz, W.S	Poaceae	Rawnal
Salaca secunda Griffith,W.	Arecaceae	Hruitung

Table 5. Aqua flora.

Scientific name	Family	Local name
Eichhornea sp.	Pontederiaceae	Dumpar
Hedychuim Gracile Roxburgh	Zingiberaceae	Aichhia
Lasia spinosa Thw.	Araceae	Zawngzang

Table 6. The common animals of Palak Wildlife Sanctuary.

Reptiles	Family	Birds	
Calotes vesicolor	Agamidae	Anthraceros alborosthris	Bucerotidae
Chrysopelea ornate	Culubridae	Buceros bicornis	Burcerotidae
Cosymbotus patyrus	Gekkonidae	Ceyx erithacus	Alcenidae
Draco maculates	Agamidae	Cyprinus sps.	Cyprinidae
Hemidactylus frenatus	Gekkonidae	Cuculus sp.	Cuculidae
H. garnoti	Gekkonidae	Dendrocygna janica	Dendrocygnidae
Manouria emys	Testunidae	Gallinula chloropus	Podicipitidae
Ptychozoon lionotum	Gekkonidae	Gallus gallus	Phasianidae
Ptyctolaemus gularis	Agamidae	G. chloropus	ralidae
Python reticulates	Boidae	Loriculus vernalis	Psittacidae
Ramphotyphlops braninus	Typhopidae	Meglaima viren	Meglaimidae
Rhapdophis subminiatus	Colubridae	Nyctyornis athertoni	Meropidae
c.cf.alticristastaus		Picus chlorophis	Picidae
Varanus bengalensis	Scinidae	Podiceps ruficollis	Podicipitidae
<u> </u>		Polyoectron bicalcaratum	Phasiandae

Science Vision © 2014 MAS. All rights reserved

#### Lalmuansangi and Lalramnghinglova

Common Animals species			
Berylmys boversi	Muridae		
Callosciurus erythracus	Sciuridae		
Capricornis rubidus	Bovidae		
Hoolock gibbon	Hylobatidae		
Macaca spp.	Cercopithecidea		
Muntiacus vaginalis	Cervidae		
Pardofelis marmolata	Felidae		
Prionai bengalensis	Felidae		
Rusa unicolor	Cervidae		
Ratufa bicolor	Sciuridae		
Sus scrofa	Elephantidae		
Tamiops mmacclellandi	Sciuridae		

over 70 species of birds were recorded from the area during a three day IBA survey,<sup>10</sup> while the presence of 136 species of avifauna and 42 species of mammals including rare and threatened primates like the Phayre's leaf monkey (Trachypithecus obscurus phayrei) and the Western hoolock gibbon (Hoolock hoolock).<sup>11</sup> Reptiles such as snakes and lizards and amphibians were found near the lake. A variety of fish exists in the lake, some of which were locally found, others being introduced. The lake is abounding with reeds, fishes and few crabs. Bear, tiger, deer, wild pig are common animals. In Mizoram, Palak Dil is the only abode of aquatic birds, with the wild duck of few species. Common animals are presented in Table 6.

# CONCLUSIONS

Palak Dil has a unique feature of biodiversity richness which differs from a survey conducted by Lalramnghinglova in 2003 and 2006 that the lake losses its value as the water quality and biodiversity are degraded. The water quality was expected to be very pure but it was found that the water quality is degrading due to developmental works and human interventions. Migratory birds which lodged on Ficus trees growing in the lake which were died because of raising up of the water volume which submerged the Ficus trees retarded the visits of migratory birds. More research is needed to see that if this is the keystone species for migratory birds that may

halt their visitations. This leaves the area marshy where Eichhornea crasipes grows on it. The area is very odorous and makes the water very dirty. The pathways, rest house and viewpoints that were made near the lake also pollute the water. Apart from the terrestrial vegetation, aquatic plants mainly hydrophytes are floating on the lake surface. These hydrophytes played a significant role in the lake ecology, since the roots of these species (*Trapa natans* var. *bipinosa*) acts as purifier of water, thus preventing the water from ferruginous. Alien species of fish introduced to the lake competes with the indigenous species. The indigenous species losses their chance of survival, so, they are almost extinct from the lake. A couple and a calf of wild elephants that were survived in 2003 no longer exists in the sanctuary in 2013. Human-induced alteration of the ecosystems disrupt the ecological balance. In situ biological conservation and eco-restoration is paramount important and need of the hour before it further deteriorates the wetland, biodiversity and bio-aesthetic value.

The present investigation provides a preliminary data which laid upon a base line data for monitoring the water quality and the biodiversity of the sanctuary.

## **SUGGESTIONS AND RECOMMENDATIONS**

- 1) The most important thing is to lower the water level and try to restore the original ecosystem by nature conservation and re-introduction processes.
- 2) Construction of alternative approach route to Miepu and Tokalo villages through Border Development Works is recommended with prior consent by giving awareness to the local people.
- 3) Replacement of exotic fish species by reintroduction of indigenous fish species.
- 4) Rest House is very near from the lake; human sound and music played by student- visitors will surely chase away the animals, so it should be prohibited.
- 5) Settlements, if any be made, at least half a kilometer away from the lake is desirable

Preliminary assessment on water quality and biodiversity in and around Palak Dil

to avoid discrimination to the animals.

- 6) Many on-going developmental works degrade the environment, pollute the water quality and disturb the unique biodiversity. So, preserving the lake and its area in its natural entity would be most desirable and attractive to the visitors to fetch earnings.
- 7) Engagement of local tourist guides can generate better income than the disastrous socio-economic ruin of the retaining wall of the lake.
- 8) If development works must go on, national eco-tourism norms should be followed, keeping in mind the future generations; and try to manage with least destruction of the natural beauty.
- 9) Clearance of the peripheral region of the lake beyond 2 m is not advocated.

## REFERENCES

- 1. Wetzel RG (2006). Limnology: Lake and River ecosystems (Third Edition). Academic Press, Santiago, California.
- Anonymous (2012). Statistical Handbook Mizoram. Directorate of Economics & Statistics, Mizoram:Aizawl, p.1.

- Personal communication of Lalramnghinglova H (2013). Presentation on Biodiversity conservation: overview, Aug. 29, 2013.
- Anonymous (1998). Standard methods for the examination of water and waste waters. (20th edition) American Public Health Association, Washington DC.
- Bridson R & Forman L (1999). *The Herbarium Handbook* (3<sup>rd</sup> ed.). Royal Boani Gardens, Kew, p. 334.
- Jain SK & Rao RR (1977). Handbook of Field and Herbarium Methods. Today & Tomorrow's Printers and Publishers, New Delhi, p. 157.
- Womersley J S (1981). Plant Collection and Herbarium Development - A Manual. FAO Plant Production and Protection Paper 33, Rome, p. 137.
- Lalramnghinglova H, Lalnuntluanga & Jha LK (2006). A survey report of Ngengpui and Palak Dil in the southern part of Mizoram. *Indian Forester*, 132, 1282–1291.
- Robertson A (1995-96). Report on a field trip to Mizoram, List of birds species observed, submitted to the Environment & Forest, Government of Mizoram, Aizawl, pp.1–20.
- 10. Birand A & Pawar S (2001). A survey of birds in Northeast India. Final Report, Center for Ecological Research and Conservation, Mysore, India.
- Roy D & Choudhury S (2007). Prioritisation of biodiversity rich sites in the State of Meghalaya. In: Setting Biodiversity Conservation Priorities for India: Vol. 1 & 2.